

2020 Fishing License and Permit Fees You must pay the trout fee to fish for or possess trout. Children under 16 years of age may fish for and possess trout if they fish with a licensed adult who has paid the current trout fee and they limit their combined catch to the daily limit of five trout. These young anglers can fish for and keep their own limit of trout if they pay their own trout fee.

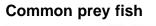
Resident Annual 16 years old and older 3-Year 7-Day 1-Day Trout Fee Lifetime 65 years old and older	\$22 \$62 \$15.50 \$10.50 \$14.50 \$61.50
Nonresident Annual 16 years old and older 7-Day 3-Day 1-Day Trout Fee	\$48 \$37.50 \$20.50 \$12 \$17.50


Season and Limits - There is a continuous open season on trout with a daily limit of 5 and a possession limit of 10. See the current lowa Fishing Regulations for a complete list of trout fishing regulations, including streams with restrictive regulations.













Mike Jacobs from Monticello, an avid fly angler, tied the dry flies and nymphs for the mayfly and caddisfly. Mark Winn, a Fisheries Management Technician for the Iowa DNR at Manchester, sketched the artwork for the black ant and the grasshopper.

Welcome to **Iowa Trout Country! Stocking Hotline:** 563-927-5736 Website: www.iowadnr.gov/trout

Big Spring Trout Hatchery 563-245-2446 Chuck Gipp Decorah Fish Hatchery

> 563-382-8324 Manchester Trout Hatchery

563-927-3276 **CATCHABLE TROUT STREAMS**

The Iowa DNR stocks 300,000 to 400,000 trout from April 1 through late autumn. More than 600 extra brood trout, weighing over 2 pounds each, are also released in small numbers into each stream.

The catchable stocking program uses rainbow trout. The number of fish stocked into each area varies, depending on length of the stream and how many anglers use [022] the area. These criteria also determine how often each area is stocked.

Surveys show there are still good numbers of trout several days after the most recent stocking and throughout the winter. Along with the stocked trout, many areas have good to excellent numbers of wild brown trout that challenge even the best anglers. Brown trout over 20 inches are possible.

Learn more about lowa's trout program on our website at www.iowadnr.gov/trout.



WHERE CAN I FISH FOR TROUT? lowa trout streams are on both public and private lands. Private lands open to public fishing will be marked with grey "Open for Public Fishing" or white "Public Fishing Only" signs. Public-owned fishing areas are typically well-marked with green "Public Hunting" or brown "Park" signs.

The Iowa DNR buys conservation easements along some streams from willing landowners to provide public trout fishing on privately-owned land. Angler Conservation Easements along private trout streams protect water resources, restore fish habitat and provide access for public fishing. These easements are an important partnership with participating landowners.

Over 16 miles of Northeast Iowa trout streams are conserved by easements. Your cooperation helps protect these "Trout Trails" and allows the public to fish as guests of the landowner.

The stream bottoms of lowa trout streams are privately-owned, except when surrounding lands are publicly-owned. If the stream access does not have a public fishing sign, assume that it is private property. You need permission from the landowner to fish areas that are not posted as open for public access.

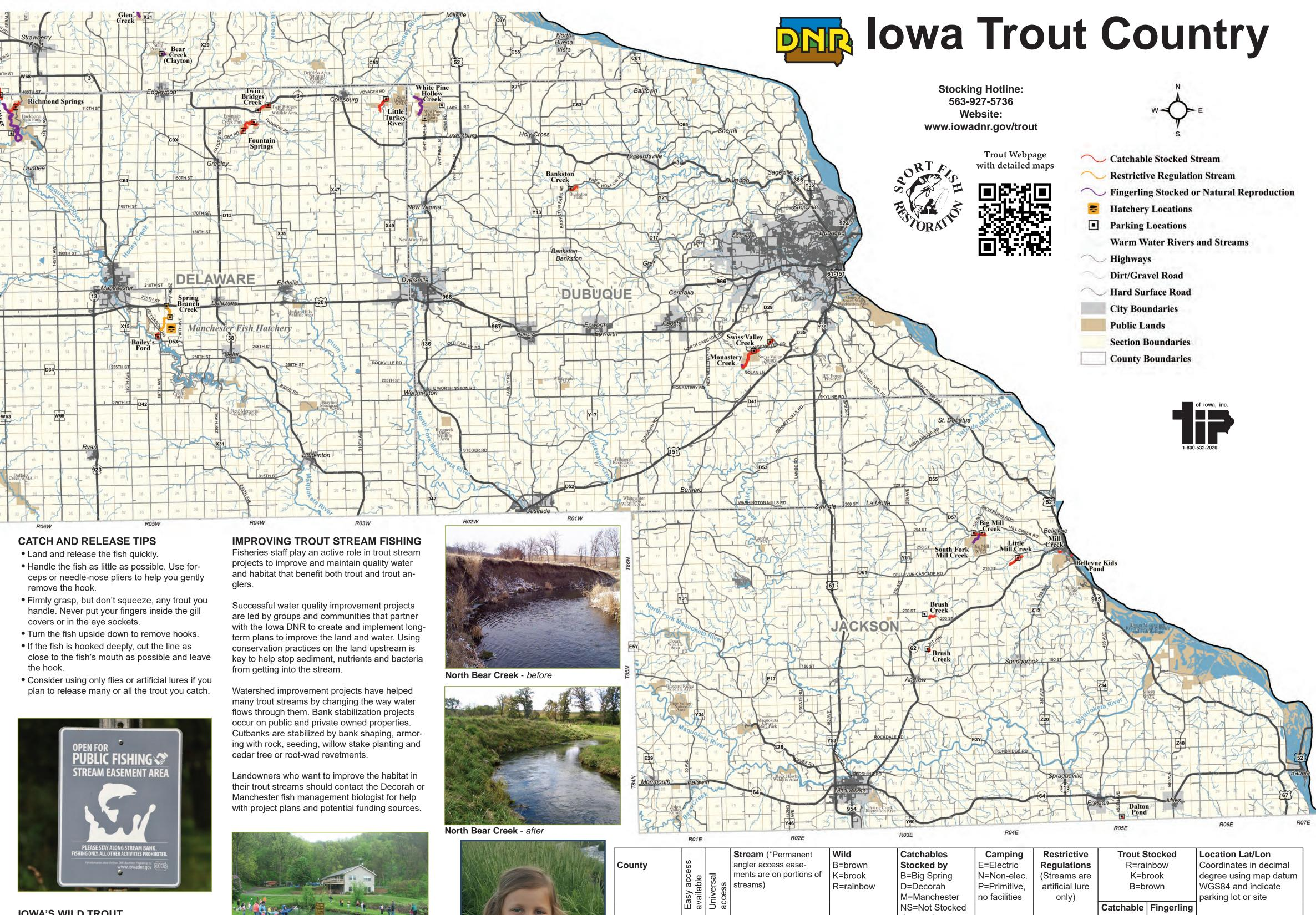
TROUT FISHING TIPS

GEAR – A light-action spinning rod or fly rod works best. Do not use line that is heavier than 6 pound test. For a fly rod, use a tapered leader with 1 to 4 pound test tippet. Use polarized glasses to help you see into the water to find fish and likely fish-holding habitat. Wear rubber boots to keep you dry.

PRESENTATION – Trout are easily spooked, making them hard to catch. Go up to the stream cautiously; when the water is clear, you may need to kneel or crawl so you are less visible. Cast upstream toward the habitat where trout may be hiding.

TERMINAL TACKLE– You can catch trout with a variety of natural food items like nightcrawlers, worms and minnows. Try also cheese, sweet corn, synthetic baits, marshmallows and salmon eggs, or artificial lures like crankbaits and spinners. When fly fishing, use imitations of aquatic insects like mayflies, caddisflies, stoneflies and midges. Terrestrial insects like grasshoppers, crickets and ants can be effective in the summer.

MATCH THE HATCH (left), has pictures of various natural food items and the corresponding lures that imitate each. Select lures or flies that match the size, shape and color of the items that trout are currently feeding on.





IOWA'S WILD TROUT

During the past 20 years, Northeast Iowa has seen a dramatic increase in the miles of stream that support populations of trout fully sustained through natural reproduction. Over 75 streams now have some level of natural reproduction and provide an excellent opportunity for anglers to pursue wild trout.

These increases occurred as watersheds were improved, in-stream habitat was installed, improved trout genetics were used, and lowa had an extended period of above average annual rainfall.

Brook trout from South Pine Creek are the only known population of native lowa brook trout. In 1995, Iowa DNR staff started to spawn trout from South Pine Creek to restore populations in other Northeast Iowa coldwater streams.

Adult brown trout are collected from the wild and are spawned. Their offspring are stocked as fingerlings into coldwater streams with suitable water temperatures and habitat conditions. Many populations of naturally reproducing brown trout have been established in Northeast Iowa streams using this stocking approach.

lowa's put-and-grow streams support wild trout fisheries or are stocked with fingerling brown trout. These streams are on private property you need permission from the landowner to fish them

Fingerling trout are also stocked into streams open to public fishing.

Find a list of wild trout streams open to public fishing on our website at www.iowadnr.gov/trout.



KIDS' TROUT FISHING PONDS Kids (15 years and younger) have their own trout fishing ponds at Big Spring Hatchery and Bellevue Station. These ponds offer a safe and easy spot for young anglers to learn the basics of fishing, with an excellent chance to reel in their first trout and earn a First Fish Award. A limited number of fishing poles and basic tackle are available for kids to use. All kids must be with a properly licensed adult (fishing license + trout privilege). There is a two trout limit per day, which includes trout caught and released. Artificial tackle is recommended for kids planning to catch and release fish.

RESTRICTIVE REGULATION STREAMS streams marked in orange on map) Portions of nine streams have special regulations for trout. There is a 14-inch minimum length limit on all trout species in upper Spring Branch and on brown trout in the middle segment of Bloody Run. There is a catch and release regulation for all trout on Ensign and Hewett Creeks, McLoud Run, South Pine Creek, and the lowest part of Waterloo Creek. There is a catch and release regulation for brown trout on French Creek and the West Fork of French Creek. There is a catch and release regulation for brook trout on Casey Springs, Falcon Springs and Creek. All stream segments with special regulations are posted with signs that describe the regulation. Only artificial lures are allowed in all stream sections with restrictive regulations.









Plan your lowa trout fishing adventure today!

Country
County
Clayton
Delaware
Dubuque
Jackson
Linn
(not on m

Easy acce available		Universal access	ments are on portions of streams)	K=brook R=rainbow	B=Big Spring D=Decorah M=Manchester	N=Non-elec. P=Primitive, no facilities	(Streams are artificial lure only)	K=brook B=brown		degree using map datum WGS84 and indicate parking lot or site	
	Еа	Un acc			NS=Not Stocked ◆=Not Stocked July/August		Unity)	Catchable	Fingerling		
			Bear Creek (Bixby)		NS				В	42.675072 / -91.400427	
			Joy Springs*		М	Р		R	В	42.676666 / -91.596722	
			Maquoketa River*		М			R	В	42.643976 / -91.579794	
			Mossy Glen	В	NS						
	•	Ė	Bailey's Ford	В	М	E/N		R		42.447789 / -91.410252	
	•		Fountain Springs	В	M	Р		R		42.618064 / -91.301048	
			Little Turkey River	В	M	Р		R		42.634472 / -91.155289	
	•	Ė	Richmond Springs	В	M	E/N		R		42.635670 / -91.560953	
	•		Spring Branch*	В	M		14-inch min.	R		42.461033 / -91.397409	
	•		Twin Bridges	В	M	E/N		R		42.631350 / -91.285079	
	•		Bankston Creek	В	М	P		R		42.558286 / -90.954971	
			Monastery Creek		NS				В	42.423057 / -90.758802	
	•		Swiss Valley (Lower)		M ♦	E/N		R		42.429667 / -90.741139	
			Swiss Valley (Upper)	В	М			R		42.423057 / -90.758802	
			White Pine Hollow		NS				В	42.628429 / -91.094124	
			Bellevue Kids' Pond		M ♦			R		42.249979 / -90.418336	
			Big Mill Creek	В	М	Р		R		42.270402 / -90.523846	
			Brush Creek		M ♦			R		42.177465 / -90.578167	
	•		Dalton Pond		M ♦	Р		R		42.037154 / -90.371894	
			Little Mill Creek	В	М	Р		R		42.249197 / -90.476612	
	•		Mill Creek		М			R		42.253686 / -90.431024	
			South Fork Mill Creek	В	NS	P				42.270402 / -90.523846	
			McLoud Run		NS		catch&release		RBK	42.012427 / -91.665362	
nap)			McLoud Run flows adja Road in Cedar Rapids.	ween Collins Road a							

10 11 12 7 28 2 10 11	12 T 8 8 8 10 11 12 ;	20TH ST 9 - 10 11 10	Chester	20TH ST V36
15_ 14 13 H 18 17 15 14	13 18 17 16 15 14 13	5 16 15 U	25TH ST	20TH BT
22 23 24 19 20 21 22 24	24 19 20 River 24		19 PH 28 28 24 24 24 24 28 24 24 24 24 24 24 24 24 24 24 24 24 24	20 20 1 22 23 351
27 26 25 29 28 27 11 26 T36 Stacyville 8	29 28 25 30 Wapsi Great 27 26 25 3 Bike Irail	A23 28 27 28 27 28 25 80 3		30 A21 Lime
	31 32	1 33 34 35 36 0TH ST . V10	AVE	31 32 B 20 B 34 35
A C C C C C C C C C C C C C C C C C C C		4 3 2 1 70TH ST	MARCH	6 5 OAK 70TH ST OAK
10 11 12 2277 4 4 10 11 12 12 12 11 10 11 12 12 12 12 12 12 12 12 12 12 12 12		12 12 12		7 8 9 10 11
15 11 13 140 17 18 15 KB 14 2	13 18 17 16 W 15 T62 1 13	17 16 15 14 13 190TH ST	17 SE 16 15 74 13	18 13 14 15 15 14 15 15 15 15 15 15 15 15 15 15 15 15 15
218 24 18 20 21 22 23 22 W	24 19 22 23 24	Lake Hendricks	Area	63 19 20 21 10 10 10 10 10 10 10 10 10 10 10 10 10
27 000 26 25 30 29 28 27 28 34 34 35 MITCHELL	25 000 30 29 00 28 27 Ricevill		HOWARD	30 29 28 27 25
34 💆 35. TH ST	Brownville 3: 33 34 35 - 38	115TH ST 35	31 3 34 35 36 91	115TH ST
3 2 1 FT42 7 4 T46 a 2		THIST	dp.	6 5 4 7 3 2 130TH ST
		140TH ST	135TH ST 135TH ST 135TH ST 10 10 10 10 10 10 10 10 10 10	8 8 140TH S
15 14 15 18 17 16 15 14 NBW H	ven 13 17 18 15 14 2 1		18 MOH	18 17 16 14 14 A46 1
22 Osage 13 20 21 22 23	20 21 22 23 24	160TH ST		19 20 21 22 23 V 160TH ST L
21 30 29 28 27 28	25 30 29 28 27 26 25 350TH ST	27 170TH ST 27	80 28 28 W 27 26	28 27 28
36 W 22 G3 34 35	36 31 32 33 34 35 3E 3	1/0 m 31 32 35 34 35 36 180TH ST 6 9 5 4 3 2 2	272	185TH ST
	У - 6' 59 4 3 2 1 В17	Hart Bond	AVE	190TH ST .
10 II Spring Creek 9 10 11 Creek T38 Orchard 320TH ST eea 17 16 15 14	2 7 8 9 10 11 12 320TH ST		3 20011131	Widlife Area 200TH S
14 13 18 17 16 15 14 <i>R</i> 16W	15 18 17 19 15 14 13 1 R15W	10 17 16 15 - 14 16 16 16 16 16 16 16 16 16 16 16 16 16	18 (17 18 15 14 13 R13W	18 177 16 12 14 - R12W

County	Easy access available	Universal access	Stream (*Permanent angler access easements are on portions of streams)	Wild B=brown K=brook R=rainbow	Catchables Stocked by D=Decorah B=Big Spring M=Manchester NS=Not Stocked ♦=Not Stocked July/August	Camping E=Electric N=Non-elec. P=Primitive, no facilities	Restrictive Regulations (Streams are artificial lure only) B=Brown Trout Only K=Brook Trout Only	R=ra B=b K=b	Stocked inbow rown prook Fingerling
Allamakee			Bear Creek	В	NS	P			
	•		Clear Creek (Lansing)	B	В			R	
			Clear Creek	В	NS	Р			
			French Creek	BK	NS	P	catch&release [B]		
			Hickory Creek	В	В			R	
			Lansing Wildlife Area Creek	BK	NS	P			
	•	لغ	Little Paint	ВК	В	N		R	
	•	Ē	Paint Creek	В	В	N		R	
			Patterson Creek*	В	D ♦			R	
			Pine Creek	BK	NS	Р			
	•		Waterloo Creek	B	D	P	catch&release	R	
			West Branch French Creek	BK	NS	P	catch&release [B]		
	•		Wexford Creek	В	B			R	
Clayton			Bear Creek (Bixby)		NS				В
	•		Big Spring Kids' Pond		В	N		R	
	•		Bloody Run Creek	В	В	N/P	14-inch min [B]	R	
	•		Buck Creek		B ♦	N		R	
			Hewett Creek (Ensign Hollow)	В	NS	P P	catch&release	R	В
			Joy Springs* Maquoketa River*		M	P		R R	B
			Mossy Glen	В	NS				
			North Cedar Creek	BK	B	P		R	
	•	لغ	Sny Magill Creek	В	В	Р		R	
			South Cedar Creek		Β ♦			R	В
	•		Turkey River		B	Р		R	
			-]	1	
Delaware		•	Little Turkey River	BB	M	P E/N		R R	В
	•	لغ	Richmond Springs	Б		ļ			
	•		Twin Bridges		M	E/N		R	
Dubuque			White Pine Hollow		NS				В
Fayette			Bear Creek		В ♦			R	
Tayette			Brush Creek		NS				В
			Dutton Springs Creek	K	NS				
	•		Glovers Creek		В	Р		R	В
	•	لغ	Grannis Creek	В	В	Р		R	
	•		Mink Creek*	В	В			R	
	•		Otter Creek*		B ♦	N		R	В
Llowerd			Dirally Croak	R	D			R	
Howard			Bigalk Creek	K					
Mitchell	•		Spring Creek		D			R	В
	•		Turtle Creek*	В	D			R	
			Wapsipinicon River		D •			R	
Winneshiek	•		Bohemian Creek		D			R	В
			Canoe Creek	В	NS				
			Casey Springs	BK	NS		catch&release (K)		
	•		Coldwater Creek	BR	D	Р		R	
			Coon Creek	В	D	Р		R	
	•		Dunning Spring		NS				K
			Falcon Springs	K	NS		catch&release (K)	-	
	•		North Bear Creek*	B	D	P		R	
			Pine Spring Creek*	ВК	NS		catch&release (K)		
	•		South Bear Creek*	B	D	N/P		R	
			South Pine Creek	BK	NS D	P P	catch&release		
	•		Trout River Trout Run	BB	D			R R	
		لغ							
	•		Twin Springs	B	D	E/N		R	
1			West Canoe Creek*	B	D ♦			R	

Go Outdoors Iowa with New Licensing App

Iowa DNR recently launched Go Outdoors Iowa, a new licensing system that makes it easier to buy, store and renew your fishing license. You can sign up to auto-renew your licenses, buy a collectible hard card, carry your license on your phone and reprint current licenses.



UPGRADE YOUR PAPER LICENSE TO THIS DURABLE HARD CARD ON CUSTOM ART FOR ONLY \$5!

43.434564 / -91.948782

43.315912 / -91.629177

43.311374 / -91.791196

43.33892 / -91.87055

43.38205 / -91.80648

43.449434 / -91.616945

43.449434 / -91.616945

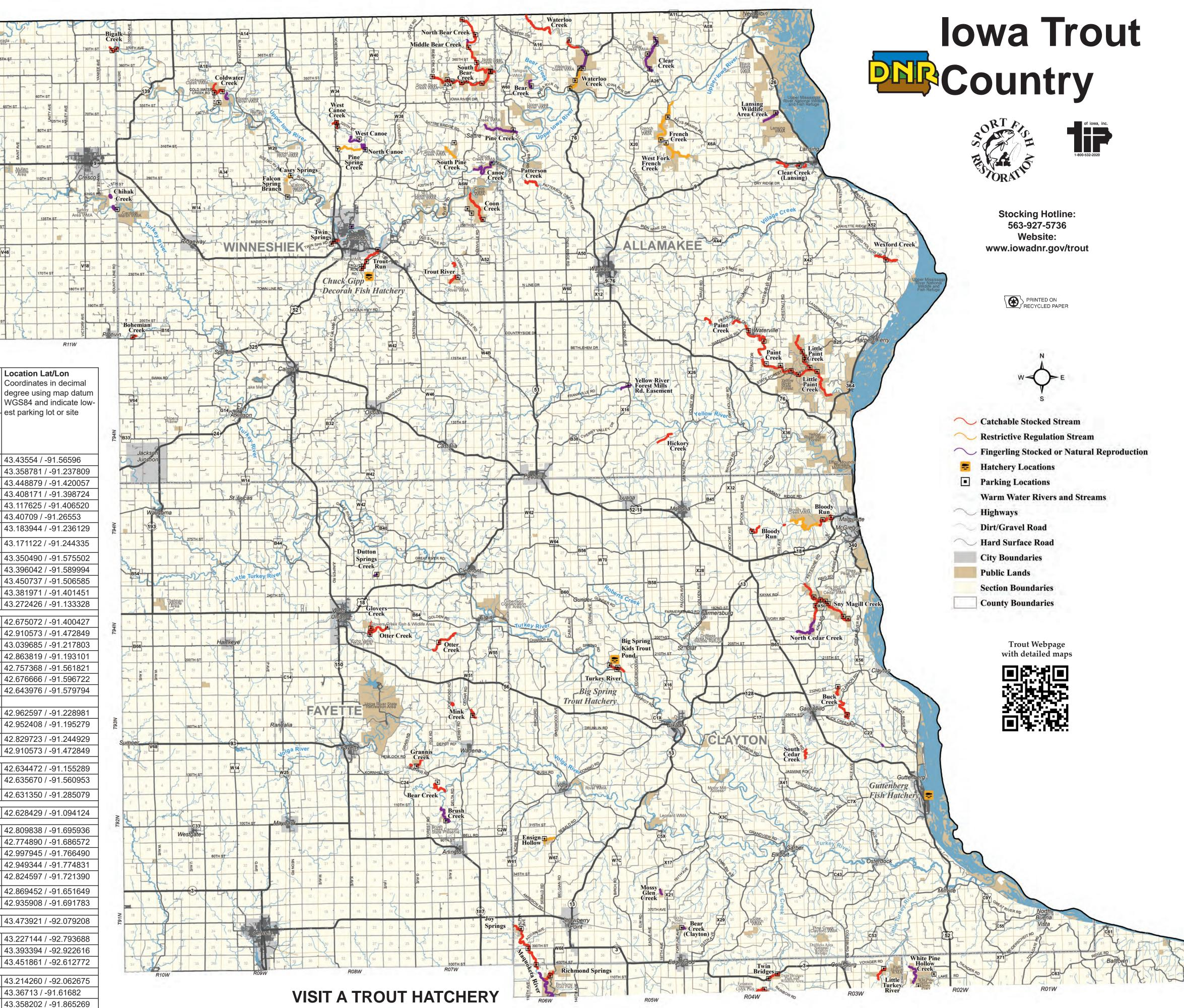
43.385440 / -91.663031

43.264155 / -91.661142

43.290393 / -91.759205

43.298393 / -91.812067

43.402151 / -91.806966



MANCHESTER TROUT HATCHERY – 4 miles southeast of Manchester in Delaware County. Originally built in the 1890s, it is one of the oldest hatcheries in the nation. The spring supplies water to the hatchery at 2,000 gallons per minute.

Large brood trout are kept at the hatchery to provide eggs (female) and milt (male) to produce trout. Rainbow, brown and brook trout are spawned at Manchester; 500,000 to 700,000 fish are produced each year. After hatching, the fry (hatchlings) are raised in tanks inside the hatchery until they reach 2 to 4 inches, when a portion of the fingerlings are transferred to the Big Spring and Decorah Rearing Stations where they are raised until they are 10 to 12 inches.

BIG SPRING TROUT HATCHERY – along the Turkey River 10 miles northwest of Elkader in Clayton County. About 150,000 rainbow trout are raised in Iowa, producing 4,000 gallons per minute, and from fingerling to catchable-size and stocked into is the start of the very popular trout stream, Trout coldwater streams and community fishing lakes

and ponds. The largest coldwater spring in lowa provides 10,000 gallons of water per minute to the hatchery.

There is an angler access trail along the river, a trout pond open to public fishing and a kids' trout fishing pond. The hatchery and Turkey River are open to visitors and public fishing year round.

CHUCK GIPP DECORAH FISH HATCHERY – 2 miles south of Decorah in Winneshiek County. Built in the 1930s by the Civilian Conservation Corps (CCC). About 145,000 rainbow trout are raised from fingerlings to catchable-size and stocked into coldwater streams and community fishing lakes and ponds.

The water supply for the fish hatchery is Siewers Spring and is the second largest coldwater spring Run.

TROUT FISHING IN COMMUNITY LAKES AND PONDS



Community trout stockings offer a "close to home" option for anglers in cities and towns across Iowa. Between 1,000 to 4,000 catchable-sized rainbow trout are released twice a year at 18 locations between October and April.

These cool weather stockings provide easy access trout fishing opportunities in areas that cannot support trout during the summer. A family-friendly event is often paired with the stocking to help anglers have success and fun while fishing.

For more information about trout fishing in community lakes and ponds, go to www.iowadnr.gov/fishlocal.

